




STRATEGIC PLAN 2013 2018

TORONTO Green Streets



Sheila Boudreau, OALA, OPPI (Prov.)
Urban Design, City Planning
Federation of Canadian Municipalities
Sustainable Communities Conference
Feb.11, 2015





Toronto **Green Streets**: Moving from Policy to Practice

Green Streets Playbook





Green Streets Playbook






- + A Guide to
 Project
 Prioritization
- + The Politics of Mega-Projects

ALL ABOUT THE GREEN

Building Urban Spaces with Nature in Mind







Toronto flooding gives city a double whammy:

Hum Opinion / Commentary

record ste

Aging infi How to get ahead of the storm with green infrastructure

As Toronto mops up from its stormy wake-up call, it's time to have a discussion about how to respond to the dark, costly clouds on the horizon.

By: Christo

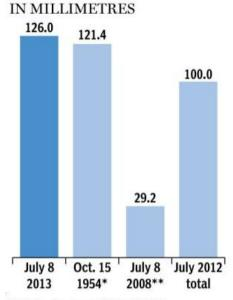
Compare Toronto

But as the only is the grown he

The ostri heads in t unprover believe.



RAINFALL IN TORONTO



- *Single day record for rainfall
- **Previous record rainfall for July 8

NOTE: All data recorded at Lester B. Pearson International Airport.

SOURCE: ENVIRONMENT CANADA JONATHON RIVAIT / NATIONAL POST

GLOBE EDITORIAL

A ditch in time will save cities from floods

The Globe and Mail Published Tuesday, Jul. 09 2013, 6:39 PM EDT Last updated Tuesday, Jul. 09 2013, 6:53 PM EDT





National Complete Streets Coalition

Tweet

Q





What the city can do to improve our health

Easy access to grocery stores and walkable neighbourhoods play a significant role the health of Torontonians.



Where you live in a city defines how healthy you are. Often, we think of health in t hospitals and clinics: matters for the province to look after. Yet, the environment work and play has an enormous impact on our health.

No level of government has as much power to directly shape these factors as the city hall issue and in no area is this more obvious than chronic diseases like heart diabetes and osteoporosis...

Doctors often recommend the "exercise and diet" strategy to prevent and treat dia ailments. We should apply the same action plan to build and govern our cities.

What if city council took our health into account when designing neighbourhoods gaining favour in major cities around the world is "complete streets," a city-plann promotes development of streets usable by all citizens, whether they are pedestria drivers or transit users.

Toronto Star, July 25, 2014

Danyaal Raza is a community family physician and serves on the Ontario College of Fa Poverty & Health Committee.

Edward Xie is an emergency physician and lecturer at the University of Toronto.



Shawn Micallef @shawnmicallef

General rule.



development of streets for all citizens, whether they are pedestrians, cyclists, drivers or trans




STREETS / Coordination



Toronto City Council (2013)

City of Philadelphia Green Streets Design Manual



planning, design a proposed appro


DISTRICT OF COLUMBIA

DEPARTMENT OF TRANSPORTATION



GREEN INFRASTRUCTURE STANDARDS

2014





Boston's Complete (r) Streets





Green Streets Structure

CORE GROUP

Toronto Water / City Planning

WORKING GROUP

City Planning / Toronto Water
Parks, Forestry & Recreation
Transportation Services
Engineering & Construction Services

ADVISORY GROUP

(in progress...)

TRCA, CVCA
MOE
Universities

BIA Office TTC TPA **NGOs**

Utilities

Industry



Green Streets Work Plan

Part I Research & Consultation

Part II Integration with **Complete Streets Guidelines**

Part III **Green Streets Guidelines Document** & Maintenance Plans





Green Streets Playbook

Be Strategic

Change the Rules

Culture Shift

Policy on the Ground

Design Matters


Make it Sustainable

Vision









Toronto's **Official Plan Vision**/ Green Streets related policies:

Attractive, tree-lined streets with shops and housing made for walking. Clean air, land and water.

Green spaces of all sizes and public squares that bring people together. Beautiful architecture and urban design that astonish and inspire.







Trees





Wet Weather Flow Management


Policy

DA TORONTO

August 2003

Stormwater





Ministry of Municipal Affairs and Housing

2014 Provincial Policy Statement

"Planning authorities should promote **green infrastructure** to complement infrastructure." (1.6.2)

Def'n: "...natural and human-made elements that provide ecological and hydrological functions and processes. **Green infrastructure** can include components such as natural heritage features and systems, parklands, stormwater management systems, street trees, urban forests, natural channels, permeable surfaces, and green roofs."





WATER
quality, quantity, efficiency)
ECOLOGY
AIR QUALITY

...co-benefits...

What are 'Green Streets' - for Toronto?

A right-of-way with a variety of green infrastructure design and operational treatments that manages stormwater at-source, and achieves the broad objectives of the Toronto Green Standard.







'Green Streets Playbook'

Change the Rules

Culture Shift

Be Strategic

Vision

Policy on the Ground
Design Matters

Make it Sustainable





At the peak of winter or summer, our new housing will become uninhabitable within less than 48 hours after the grid goes down.

Toronto water supply is estimated at between 6 and 7 days after the water treatment plants go down.

(Credit: Ted Kesik)

Toronto needs a Plan A
Toronto needs a Plan B
Toronto needs a Plan C
Toronto needs a Plan D
Toronto needs a Plan E
Toronto needs a Plan F
Toronto needs a Plan G

Messaging

TIME TO LEAD

Unhealthy neighbourhoods play big role in obesity, diabetes epidemic

LISA ROCHON

SPECIAL TO THE GLOBE AND MAIL

Last updated Friday, Aug. 24 2012, 4:01 PM EDT

Shade Guidelines The role of supportive environment

becomes increasingly important as a potential trigger of healthy behaviour in everyday life, particularly in children.

OTTAWA CHARTER FOR HEALTH PROMOTION, 1986.

July 2010

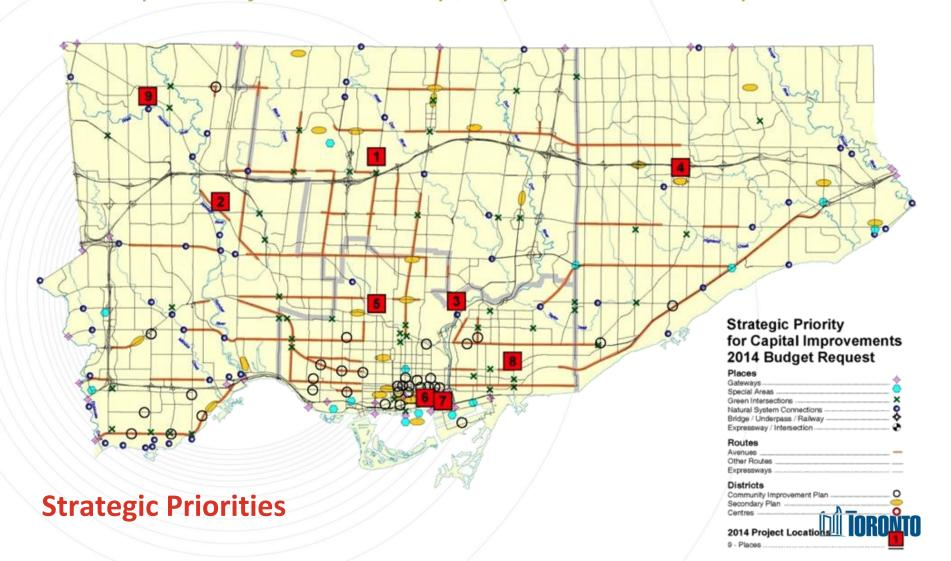




Walk dowr marg The (

Find Funding

CIVIC DESIGN / CAPITAL PROGRAM 2014 Capital Projects Underway / 5 year Coordination process





2014 Grey to Green Conference

Economics of Green Infrastructure / 'Designing for Health'
Design charrette team for Toronto site (province-wide program)







Successes



(Photo: 700 St. Clair Ave. W.)





Economic benefits...

NYC

Greening Pilot Projects / 48% increase in retail sales!



Janette Sadik-Khan @JSadikKhan

Why not a #tbt for streets? 139th St & 5th Ave, Harlem, before/after. Proud to have helped create safer

@NYC_DOT sts

Principal with @BloombergAssoc and former NYCDOT Commissioner, committed to delivering programs to improve safety, mobility and sustainability worldwide.







'Green Streets Playbook'

Be Strategic

Change the Rules

Design Matters

Vision

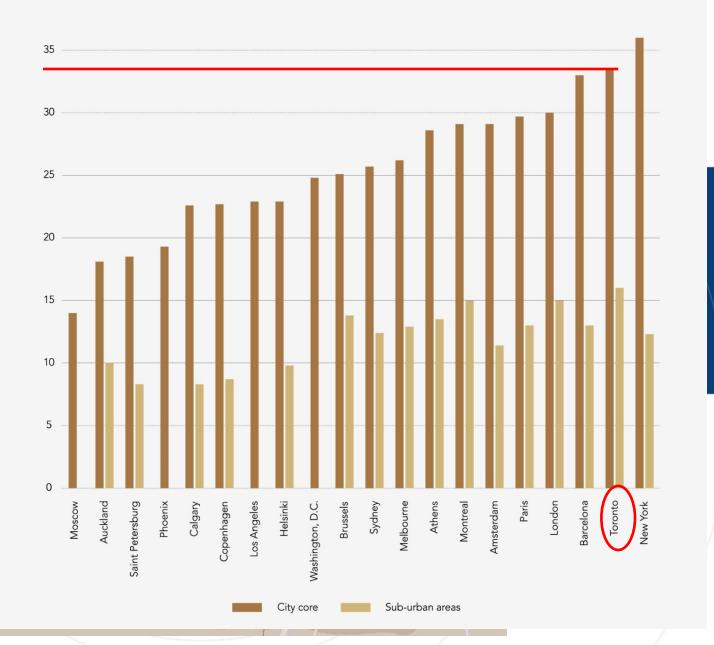
Culture Shift

Policy on the Ground

Make it Sustainable



LAND ALLOCATED TO STREET (LAS) IN CITIES, EUROPE, NORTH AMERICA & OCEANIA



Toronto Streets

Total length of lanes = Halifax to Vancouver & back!



Streets

STREETS

AS PUBLIC SPACES







PARKS + OPEN SPACE

The Great (Urban) Outdoors

While it's true that a city's skyline defines its character in the postcard sense, at the human scale, we identify with the spaces between buildings.

Recent research also suggests that open spaces and a high quality public realm add significant value (think real estate along Central Park in New York).

But making room for open space can be a significant challenge especially for major, dense metropolises. Not everyone can recreate New York's Central Park.

Clearly, there are huge opportunities in existing underutilized spaces to transform them into parks. Often, these spaces are linear, like New York's High Line and Chicago's Riverwalk. These projects require design innovation and engineering ingenuity, but ultimately provide unique outdoor experiences and connective tissue between different parts of the city.

MOST PEOPLE REMEMBER THEIR FAVORITE CITY EXPERIENCE TAKING PLACE OUTDOORS—EITHER IN A PARK OR ON A STREET

PARK/ STREET

65% remember their favorite experience being in a park or on a street

PRIVATE Building

22% remember their favorite experience taking place in a private building

(Credit: Sasaki/ State of the City Experience Report, 2014)

Copenhagen unveils first climate-change adapted neighborhood



A visualization of the center square of St. Kjeld. The section of Copenhagen is the first neighborhood in the world to use vegetation and water to prepare for rising sea levels and other consequences of climate change. Tredje Natur

(Credit: Elisabeth Braw, Jan.26/15)





'Green Streets Playbook'

Culture Shift

Be Strategic

Change the Rules

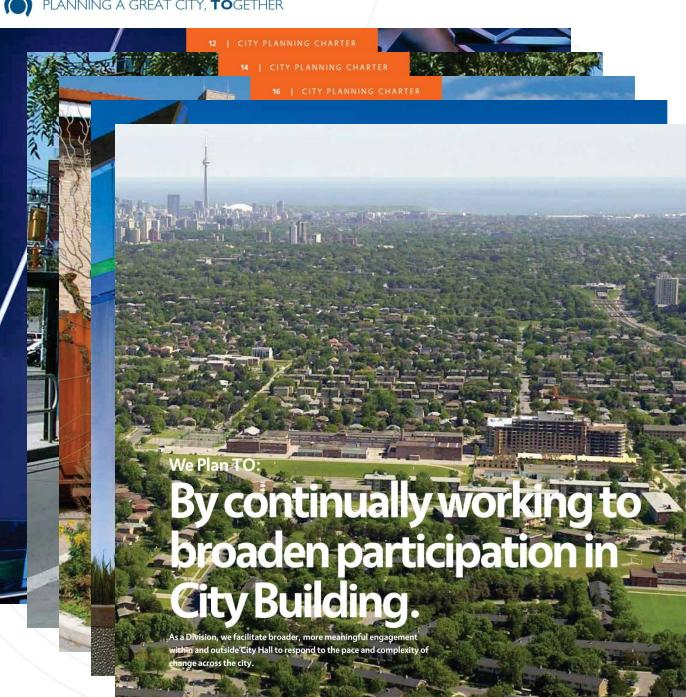
Vision

Policy on the Ground

Design Matters

Make it Sustainable

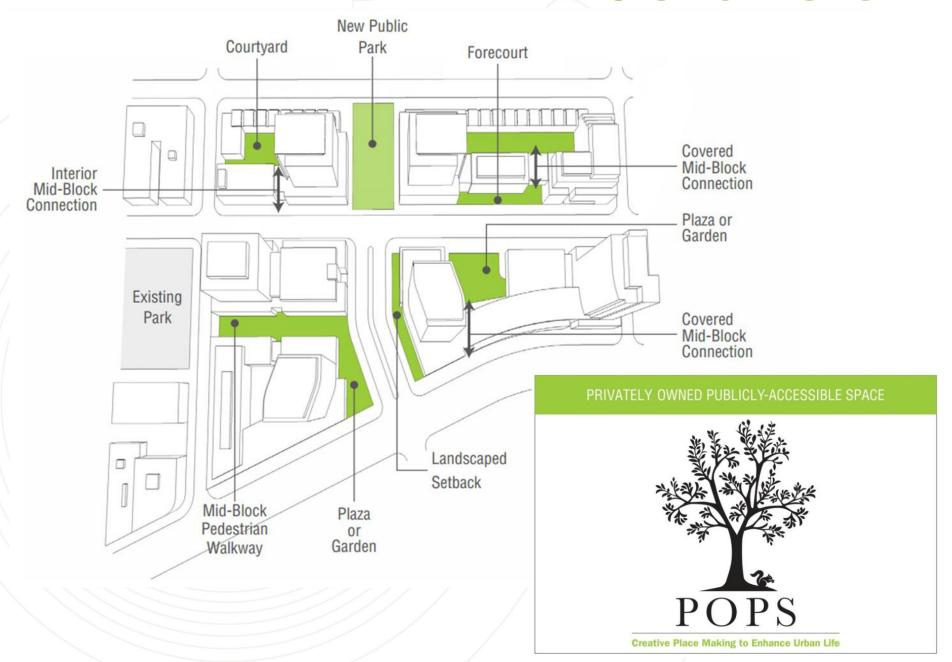




CITY PLANNING **STRATEGIC** PLAN 2013 2018



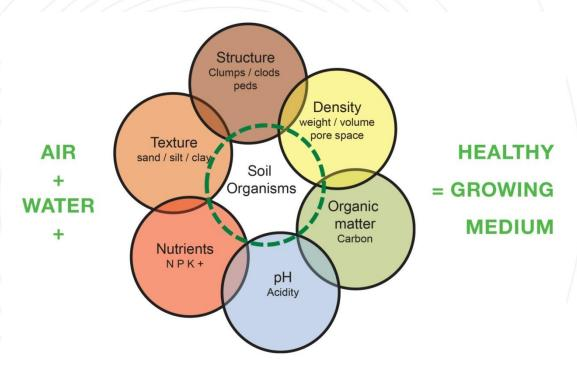
Site Plan Review



Project Delivery

Bioretention Soils

...knowledge gaps, scheduling issues, contractor coordination





Loamy growing medium mix with peds is desirable.



Sandy growing medium mix without peds (i.e. screened) should be rejected.



(Credit: James Urban)



'Green Streets Playbook'

Be Strategic

Change the Rules

Culture Shift

Design Matters

Policy on the Ground

Make it Sustainable





City of Ravines





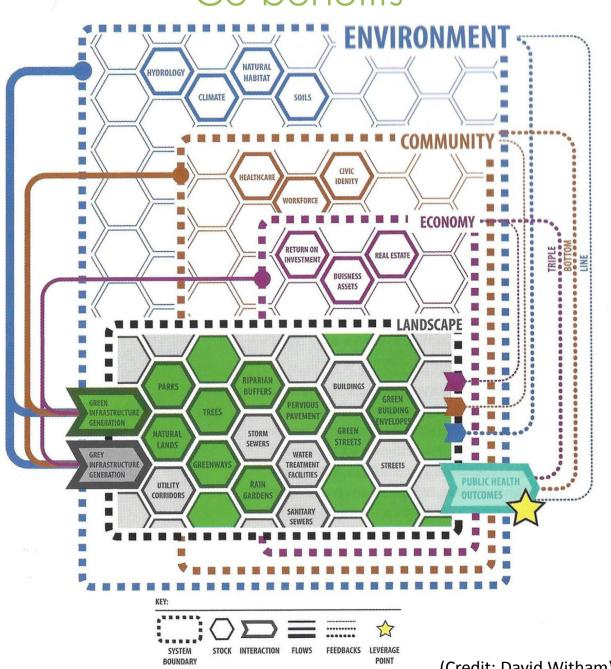
The City





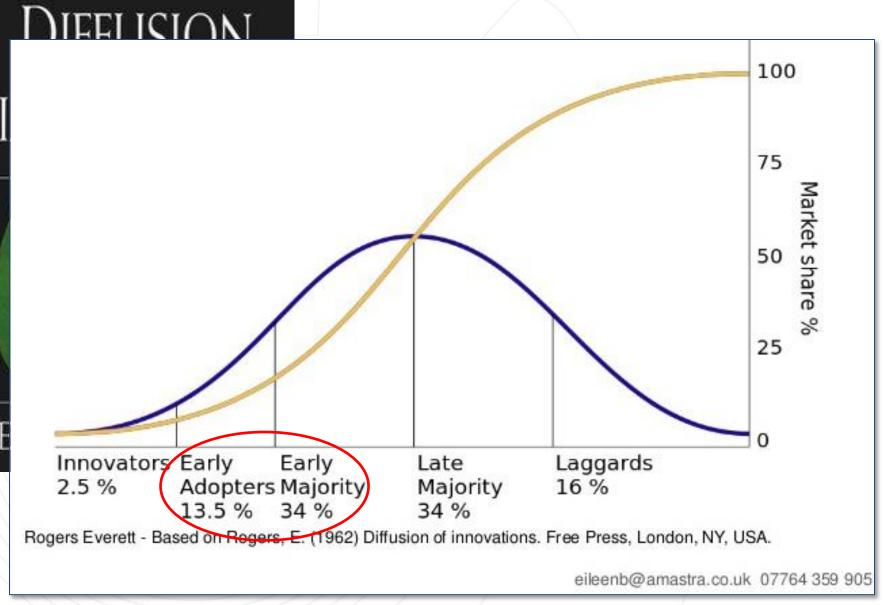
Co-benefits

Green + Grey



(Credit: David Witham)

Adopting Innovation





(

Canopy Size and Climate Change

Growing Trees in City Sidewalks




Presented by Clara Kwon OALA CSLA

Tree Planting Solutions in Hard Boulevard Surfaces Best Practices Manual

Project # A21065

Date February 8, 2013

Recipient City of Toronto Submitted by
DTAH, Lead Consultant
ARUP, Engineering
James Urban, Urban Trees + Soils
Urban Forest Innovations, Arborist

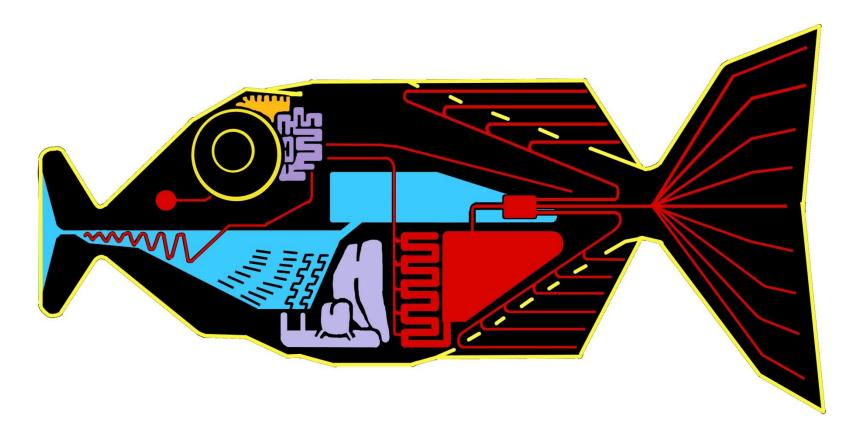


dtah | ARUP | James Urban - Urban Trees + Soils | Urban Forest Innovations Inc.





BABEL FISH



(Credit: Matthew Mobbs)



'Green Streets Playbook'

Design Matters

Be Strategic

Policy on the Ground

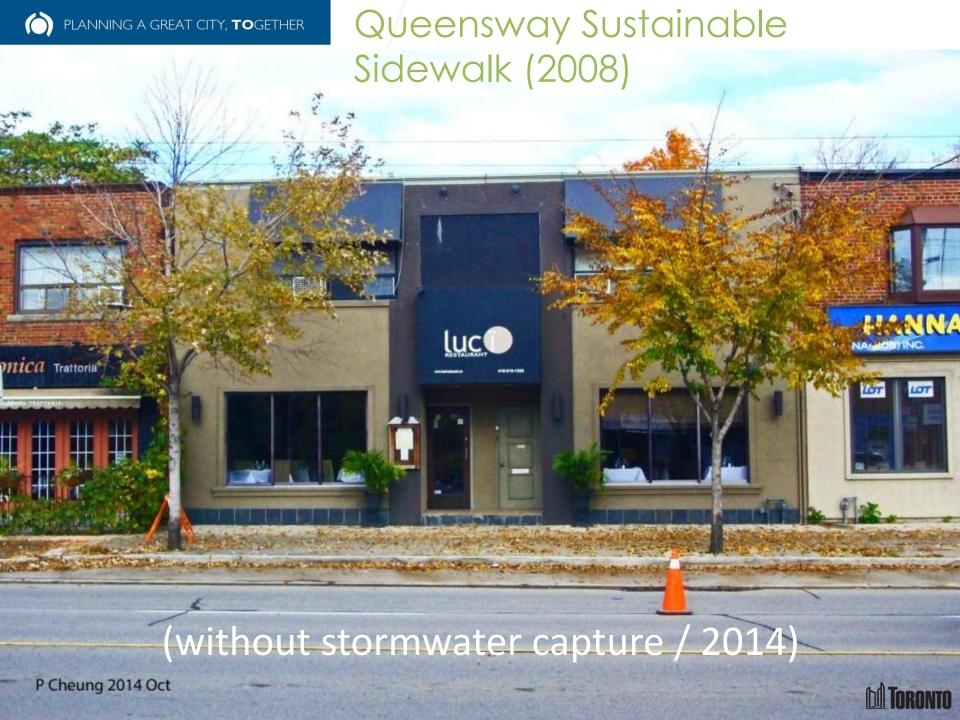
Vision

Culture Shift


Change the Rules

Make it Sustainable





Queensway Sustainable Sidewalk (2008)



Keele St. (2013)

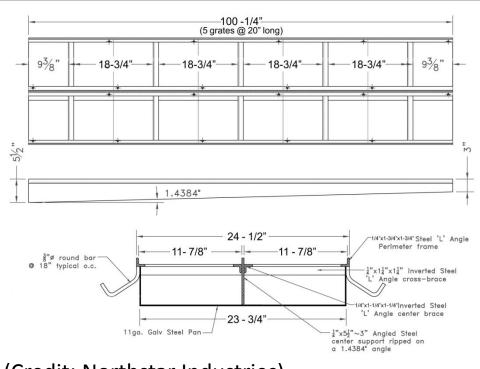







Challenge: Trench Drain System

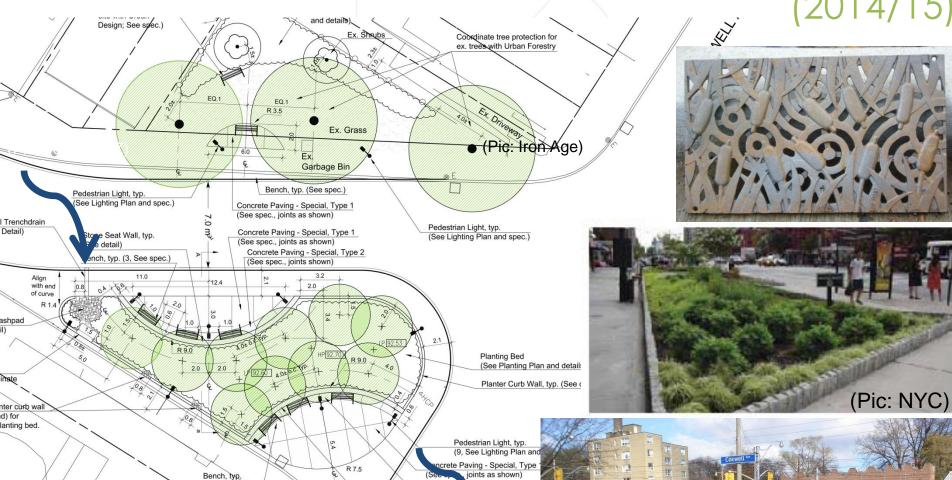
...knowledge gaps, skill sets, project coordination issues...





(Credit: Northstar Industries)

Fairford Ave/Coxwell Ave



Concrete F



Fairford Ave / Coxwell Ave (2014)









'Green Streets Playbook'

Design Matters

Policy on the Ground

Make it Sustainable

Vision

Culture Shift

Be Strategic

Change the Rules

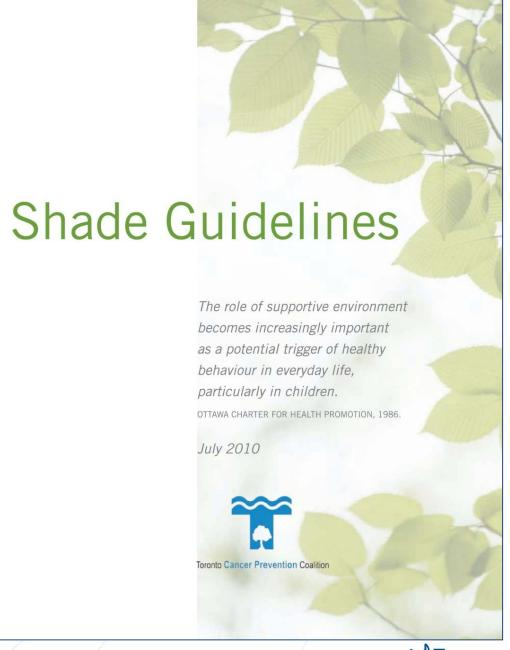


Operations & Maintenance



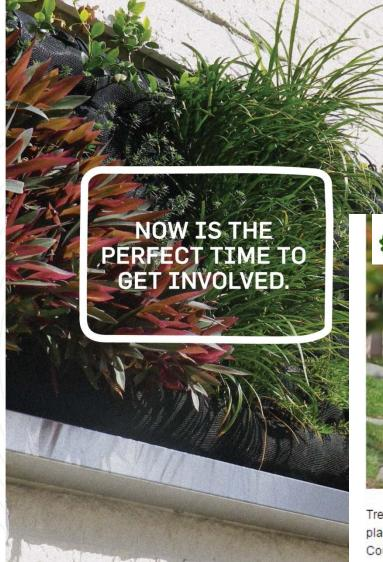
litter trapped in openings







Stewardship



Everyone has a role to play...



TreePeople's Urban Forestry program supports Citizen Foresters to organize volunteer tree plantings and tree care events along city streets and in neighborhoods throughout Los Angeles County.

(Credit: Tree People, Los Angeles)



(Credit: 2020Vision, Australia)

sboudre@toronto.ca @SheilaBoudreau @TOGreenStreets

City of Toronto Complete Streets

http://www.toronto.ca/completestreets

National Complete Streets Coalition

http://www.smartgrowthamerica.org/complete-streets

Toronto Green Standard

http://www.toronto.ca/greendevelopment

City Planning/Urban Design – Design Guidelines

http://www.toronto.ca/planning/urbandesign

Toronto Water

http://www.toronto.ca/water/stormwater

Credit Valley Conservation: Low Impact Development (LID)

http://www.creditvalleyca.ca/low-impact-development/

Toronto and Region Conservation Authority: STEP

http://trca.on.ca/the-living-city/programs-of-the-living-city/

